

Welcome Everyone!

Thank you for joining us, and thank you to **West Pawlet Volunteer Fire Department** for hosting us today!





Introduction

Michael Allen - Regrowth Planning

I am working with the Town of Pawlet to develop a Master Plan for West Pawlet Village, documenting a long-term vision for what the community would like to see here.



RUTLAND REGIONAL PLANNING COMMISSION





Committee

Jessica Van Oort Mike Beecher Bruce Sirjane Rhonda Schlangen Frank Nelson



RUTLAND REGIONAL PLANNING COMMISSION

Funded by a Municipal Planning Grant awarded by the Vermont Department of Housing and Community Development.





Purpose

My role is to help lead a community discussion about what you want, make suggestions, discuss alternatives, and document what the community decides.

The Master Plan will help identify needs and assist the town with getting grants for future projects.



SCHEDULE





POT LUCK DINNERS

The Town of Pawlet Municipal Planning Grant Committee is hosting a series of **Pot Luck Dinner Meetings** with West Pawlet residents to discuss selected topics for the Village Master Plan.

We invite you to join us at any one of our four topic meetings to enjoy some food, see the results of the recent Community Survey, and discuss topics identified in that survey as most important to local residents. We invite you to bring a dish of easy-to-eat finger foods, appetizers and other dishes to enjoy with your neighbors! Public input from these meetings will be used to craft recommendations for the Draft Plan, which will be presented in the Spring for review.



West Pawlet Volunteer Fire Dept

2806 Route 153, West Pawlet, VT

6pm-9pm Each Night

January 12th spun-spun

Roadway Intersection & Safety Improvements

Discuss desired improvements to the Route 153 / Egg St intersection, WWI monument and Rail Trail parking area and local streetscape.

January 26th

Village Revitalization & Cleanup

Discuss ways we could revitalize the village, restore vacant buildings, attract new businesses, Improve sidewalks and general cleanup.

February 9th spen-open

Corner Store

Discuss ways the town can help to attract a new corner store in the village, where it might be located and what it should include.

February

The Firehouse & Community Events

23rd open open Discuss the long-term needs of the Firehouse, how their advance other village goals, and ideas for new community



For more information, please visit: www.regrowthplanning.com/pawlet



Pot Luck Dinner Meetings:

Jan 12th: Roadway & Safety Improvements

Today: Village Revitalization

February 9th: Corner Store

February 23rd: Firehouse & Community

Events



Pawlet, Vermont

Chartered 1761

Home Government + Documents + Community + News + Calendar Employment Opportunities

FAQs Contact



DEC 31

B 0

Pawlet eNews December 31, 2022

Posted by Sean Ruck

West Pawlet Village Master Plan

The Town of Pawlet is in the process of developing a Master Plan to help guide the future of the West Pawlet Village, A Master Plan is a document—often with photos, drawings and maps—which outline the desired future vision and general goals of the community. This planning process seeks to invite local residents to provide input on what issues are most important to them and what they would like to see to help shape the

Topics of discussion can include any variety of issues, including business needs, parking, streetscape improvements, housing, zoning, recreation, water and sewer services, tourism, industry, youth and senior activities, trail improvements, and many more. But we need your help-a Master Plan needs to be developed using the input of the community—we want to hear your ideas! Please join us at any of our various events

and meetings, described below, to near different ideas and share your own.

Pot Luck Dinner Meetings

We are hosting a series of four "Pot Luck Dinner Meetings" over the next few months to bring people together and discuss some of the topics which were identified as high priority in the Community Survey. Please join us at any one of our four topic meetings to enjoy some food, see the results of the recent Community Survey, and discuss topics identified in that survey as most important to local residents. We invite you to bring a dish of easy-to-eat finger foods, appetizers and other dishes to enjoy with your neighbors! All meetings will be held at the West Pawlet Volunteer Fire Department between 6pm and 9pm on the dates noted below.

Public comments collected from these meetings will be used to craft recommendations for the Draft Plan,

Search

Search ...

Events

Tuesday, January 10

Tuesday, January 10 7:00pm Pawlet Select Board Monday, January 23 7:30pm Pawlet Planning Commi: + Google Calendar

See full calendar

Subscribe to Pawlet eNews

Email Address





www.regrowthplanning.com/pawlet

West Pawlet Village Master Plan

The Town of Pawlet is in the process of developing a Master Plan to help guide the future of the West Pawlet

Village. A Master Plan is a document—often with photos, drawings and maps—which outline the desired future vision and general goals of the community. This planning process seeks to invite local residents to provide input on what issues are most important to them and what they would like to see to help shape the plan.

Topics of discussion can include any variety of issues, including business needs, parking, streetscape improvements, housing, zoning, recreation, water and sewer services, tourism, industry, youth and senior activities, trail improvements, and many more. But we need your help-a Master Plan needs to be developed using the input of the community-we want to hear your ideas! Please join us at any of our various events and meetings, described below, to hear different ideas and share your own.

Document Downloads



AND DESCRIPTION OF THE PARTY NAMED IN	Services
territories.	





Document Downloads



West Pawlet Village Center Map



Open House Display Boards



Community Survey Results



Pot Luck Dinner Presentation 1

January 12

Intersection & Streetscape



Open House Notes



Pot Luck Meeting 1 - Notes



FAQ - Frequently Asked Questions

What is the goal of this effort?

The goal of this effort is to develop a vision document which will help guide the Town of Pawlet on achieving both short and long-term priorities for improving the community. The document can be used by local town officials, community leaders and residents to enable an organized and focused approach to getting things done. It can also be used to help leverage future grant funding for specific projects which the community supports.

How is this work being paid for?

The Town of Pawlet Municipal Planning Grant Committee (MPGC) applied for—and was awarded—a grant from the Vermont Department of Housing and Community Development through the Rutland Regional Planning Commission. Regrowth Planning, a local planning consultant, has been hired to organize the public outreach and assist the MPGC with the writing of this plan.

How can I submit comments or suggestions?

West Pawlet residents are invited to attend the various meetings and events for this effort, including the Open House, Pot Luck Dinners and presentations scheduled over the year. You may also supply the comments and questions through our online form, located here: LINK TO COMMENT FORM

COMMENT FORM



COMMUNITY SURVEY

Overview & Purpose

To help collect public input on issues important to the residents of West Pawlet, a brief survey was distributed which the viblage center and surrounding areas. The purpose of this survey was to help inform locals about the Master Plan process, identify priorities, collect input on known issues, and allow people to identify additional topics or concerns that were not previously discussed. The resulting feedback was informative to identify specific topics which should be discussed further in the later focus group meetings as well as notic individual suggestions for the Master Plan.

Survey Design

The survey questions were developed using input from the Open Home event as well as suggested topics collected from the Municipal Planning Grant Committee; the committee). Regrowth Planning developed a list of draft questions which were reviewed and discussed by the committee, which were then refined until the final text was agreed upon. The solected questions were then formatted to fit within four pages two double-sided slicesy to keep it brief and for easy misling.

The first question on the survey asked people to rank the relative importance of various general topics for the village so due the committee would have information on local priorities and identify fourforce group meetings. The remaining questions asked for additional imput or detail ou these some subjects. The last question provided an open-ended response for people to serice in about any topic they pleased. See copy of survey in Appendix! Survey Distribution

The survey was distributed in hardcopy via U.S. Powal Service and also made available rudine for people who did not receive a copy or for additional household members who wished to participate. Since the official "Village Designation" area for West pawlet is quite small, it was decided that the survey should be mailed directly to all households which were served by the West Pawlet Wastewater Treatment facility. The mailing list for wastewater bills was used as a first step to identify recipients. This list was then reviewed and compared against local tax and property data to identify property owners who lived for had mailing addresses out of town, so that air additional copy of the survey could be mailed directly to current occupants of the local home. A total of 137 paper surveys were mailed out.

The survey was additionally advertised on Facebook through the local West Pawler Neighbors group, as well as on the local From Porch Forum website.

The paper survey was mailed out on August 23rd with responses collected at Town Hall on September 29th and the closing of the online version on the evening of October 2nd.

Survey Results

Surveys Mailed Out: 1371

Paper survey responses:

Online survey responses: 24
Total survey responses: 43

Version 2.0 | November 2022

PMITTI Public Outwork and Survey Security

I'MUE)

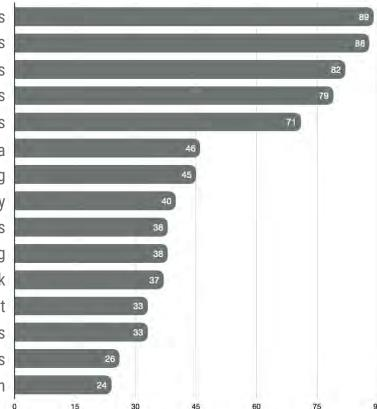
Survey Feedback



I=23 many randiper two returned by the factor versus as unbelorable to the direct base address:

PRIORITY ISSUES IN WEST PAWLET - weighted scores

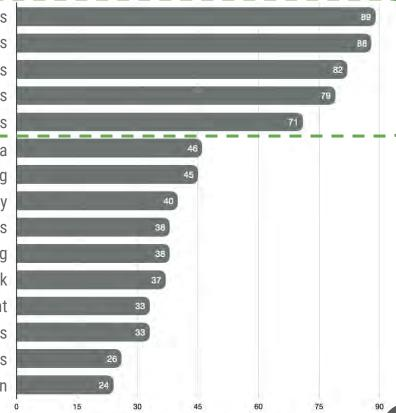
Reducing water treatment plant / sewer fees Roadway / intersection safety improvements Creation of new local businesses Cleanup and restoration of vacant buildings Pedestrian / sidewalk safety improvements Rail trail enhancements / welcome area Future of old firehouse building Increasing tourism and visitor activity Simplified zoning and permitting requirements Increased / improved parking Creation of community playground / park Relocation of WWI monument New recreation or trail opportunities Availability of affordable apartments / duplexes Creation of community garden





PRIORITY ISSUES IN WEST PAWLET - weighted scores

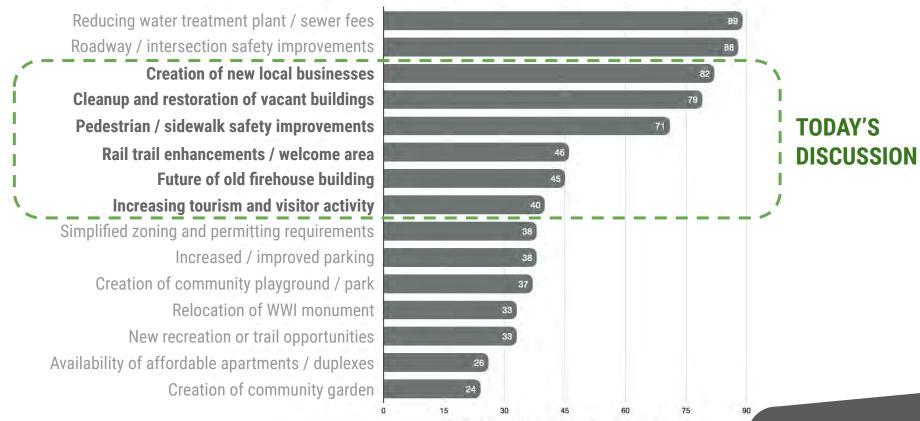
Reducing water treatment plant / sewer fees Roadway / intersection safety improvements Creation of new local businesses Cleanup and restoration of vacant buildings Pedestrian / sidewalk safety improvements Rail trail enhancements / welcome area Future of old firehouse building Increasing tourism and visitor activity Simplified zoning and permitting requirements Increased / improved parking Creation of community playground / park Relocation of WWI monument New recreation or trail opportunities Availability of affordable apartments / duplexes Creation of community garden

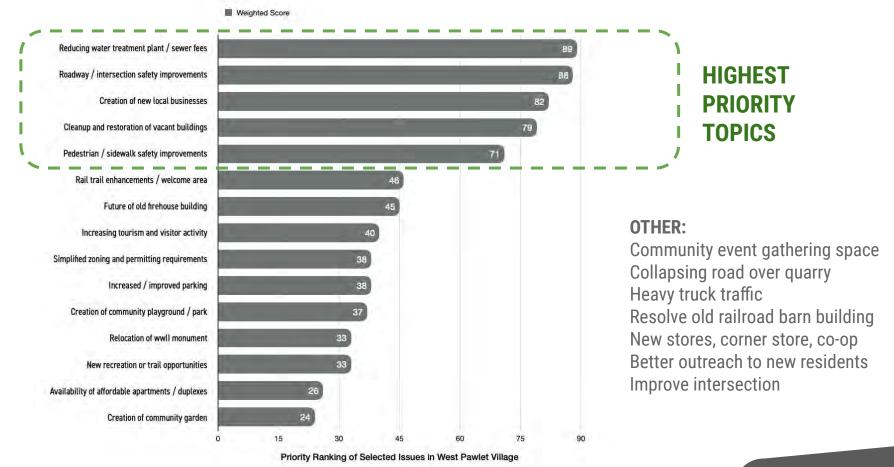


HIGHEST PRIORITIES



PRIORITY ISSUES IN WEST PAWLET - weighted scores







Workform Young

If the existing WWI monument were to be relocated, where do you feel would be the best location for it?

This question provided people with five choices:


- Leave it where it is but provide landscaping and intersection safety improvements around it).
- Relocate to a new park/scating area near the Firehouse Annex building
- Relocate to a new park/scating area near the Rail Trail parking area.
- Relocate to a new park/scaling area near the Rail Trail trail head.
- · Other write-in answer

Since people were given the freedom to select more than one option, it was (for example) possible for them to aelect all three of the relocation options provided. This means that someone indicating they wanted the incomment to remain had only one "vote", while someone who wanted to relocate the monument could potentially vote three times. To account for this, we first look at the total number of people who wanted the monument to remain where it is (vs.) the total number people who wanted it to be relocated (somewhere). The results of this breakdown shows that 23 people preferred that it remain where it currently is, 15 people wanted to see it relocated, and four were in support of rither.

We then looked at only the responses which supported one of the different relocation options to see which locations were the most popular, Of

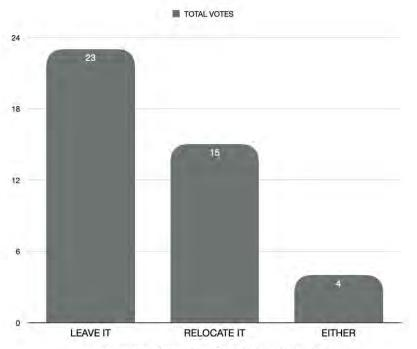


the people who indicated support for one or more relocation options, the option near the Friedman Annex building was the most popular. This was followed by the Rail Trail Trailhead. The least popular relocation option was near the Rail Trail parking area. Note that because people were allowed to select multiple relocation options, the total number of votes for the different options (25) exceeds the number of people who voted to relocate it or were identified as "cither".



A WWY Monument Relocation - Response Distribution

PAGE 6 FAMILY Florida Durrench & Street Page 20 Worston Z.D. Wovember 2022



Breakdown of responses - Future Monument Location



Two people did ma other a larre/relation appare, however write in the "soluto" consister field that also consist in a right venue in he mained. Others indicated they would support land leaving a where's our and at least our relations option, in they were identified as "rights".

West French Volume MATTER PLAN

3 If the existing WWI monument were to be relocated, where do you feel would be the best location for it?

This question provided people with five choices:

- . Leave it where it is that provide landscaping and intersection safety improvements around it).
- · Relocate to a new park/scating area near the Firebouse Annex building
- . Relocate to a new park/scating area near the Rail Trail parking area.
- · Relocate to a new park/scaling area near the Rail Trail trail bead.
- · Other write-in answer


Since people were given the freedom to select more than one option, it was (for example) possible for them to acleet all three of the relocation options provided. This means that someone indicating they wanted the monument to remain had only one "vote", while someone who wanted to relocate the monument could potentially vote three times. To account for this, we first look at the total number of people who wanted the monument to remain where it is (vs.) the total number people who wanted it to be relocated (somewhere). The results of this breakdown shows that 23 people preferred that it remain where it currently is, 15 people wanted to see it relocated, and four were in support of either.

We then looked at only the responses which supported one of the different relocation options to see which locations were the most popular. Of



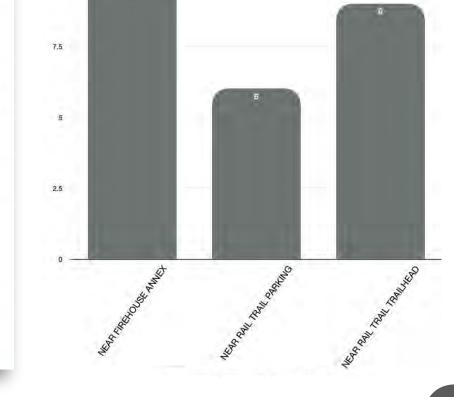
10

the people who indicated support for one or more relocation options, the option near the Frebouse Annex building was the most popular. This was followed by the Rail Trail Trailliead, The least popular relocation option was near the Rail Trail parking area. Note that because people were allowed to select multiple relocation options, the total number of votes for the different options (25) exceeds the number of people who voted to relocate it or were identified as "either".



WWY Monument Relocation - Response Distribution

HART II - DISSE DUTHACK & STORY PROTEST Wirson Z.D | November 2022




TOTAL VOTES



¹ Two people 6d not when a horse charact opinion, however wends in the "reduct" consumer field that they gramed it is risher manip or he naved. Others indicated they could suppose hind fracing it solves it one and at head and related in option, to they were identified as "rights"

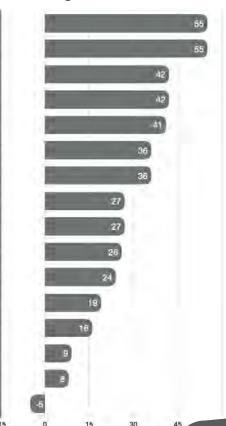
HOW NEEDED ARE EACH OF THE FOLLOWING RAIL TRAIL IMPROVEMENTS?





MOST DESIRED CHANGES IN WEST PAWLET - weighted scores

Roadway intersection alignment and safety improvements Construction at the former Dutchies site to create a local commercial store Speed limit enforcement and/or reduced speed limit Improved roadway and vehicle signage Renovation of the existing Firehouse annex building to create a local store Restoration of existing slate sidewalks Village landscaping and beautification New or improved sidewalks ADA accessibility improvements New crosswalks More affordable apartments and duplexes from existing structures Creation of public overlook or trail along the Indian River Local wayfinding and visitor tourism signage Removal of the existing Firehouse annex building to create outdoor space/parking More on street parking More affordable apartments or duplexes created from new construction





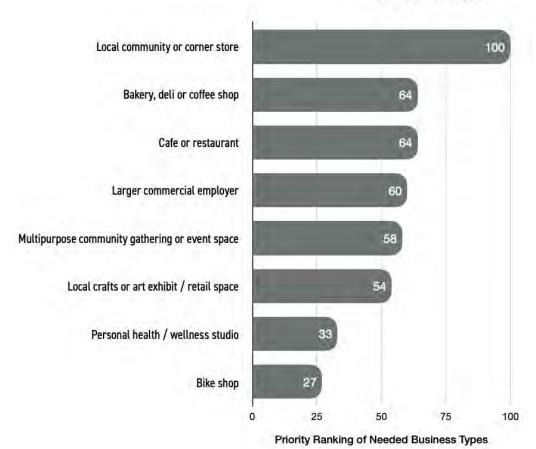
MOST DESIRED CHANGES IN WEST PAWLET - weighted scores

Roadway intersection alignment and safety improvements 55 Construction at the former Dutchies site to create a local commercial store Speed limit enforcement and/or reduced speed limit Improved roadway and vehicle signage Renovation of the existing Firehouse annex building to create a local store **Restoration of existing slate sidewalks** Village landscaping and beautification **New or improved sidewalks ADA accessibility improvements** New crosswalks More affordable apartments and duplexes from existing structures Creation of public overlook or trail along the Indian River Local wayfinding and visitor tourism signage Removal of the existing Firehouse annex building to create outdoor space/parking More on street parking More affordable apartments or duplexes created from new construction

TODAY'S
DISCUSSION

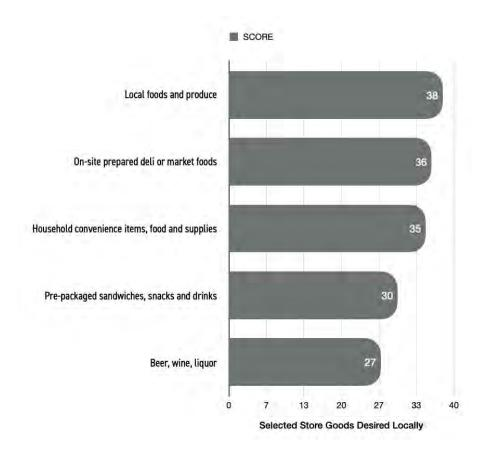






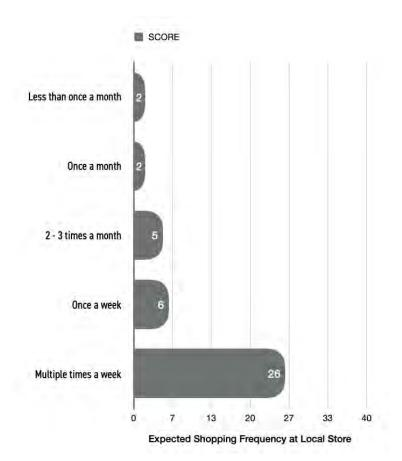
How needed are each of the following types of businesses in West Pawlet?





If a local community store could be established in West Pawlet, what goods would you like it to sell?





If a local community store could be established which carried the items you selected above, how often do you think you would shop there?



Describe the ideal future "vision" for West Pawlet in 3 words:

- 1. Community together semi-modern
- 2. safer more convenience
- 3. I don't know
- 4. Connected Neighborly Social
- 5. Quaint local town
- 6. Peaceful friendly community
- 7. Clean lively historic
- 8. Historic friendly quaint
- 9. Lawn care store safe
- 10. freedom from 'gunschools'
- 11. Safe walkable pleasant

- 12. Ideal family town
- 13. Convenience Variety Participation
- 14. Leave As Is
- 15. Inclusion Health Wellness Tourism
- 16. Improved Use of Existing Buildings
- 17. Overtaxed Overtaxed Overtaxed
- 18. Keep W-Pawlet Funky
- 19. Active community artistic
- 20. Enjoy Life Here
- 21. Community Opportunity Beautification
- 22. Quiet Welcoming Outdoor activities

- 23. Simple elegant functional
- 24. restoration beautify desirable
- 25. historical and quaint
- 26. Beautiful productive helpful
- 27. Beautiful Ecological
- 28. Rural Historic Simple living
- 29. Safe Quiet Healthy
- 30. Great for Future
- 31. Welcoming Commerce Neighborhoodfocused
- 32. Hometown Friendly Relaxing

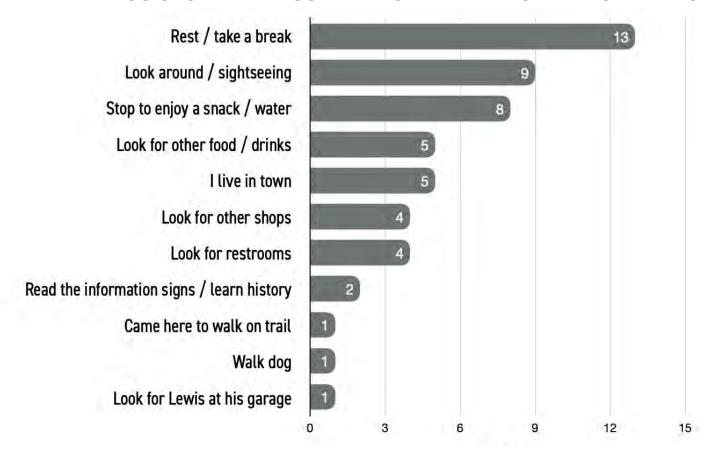




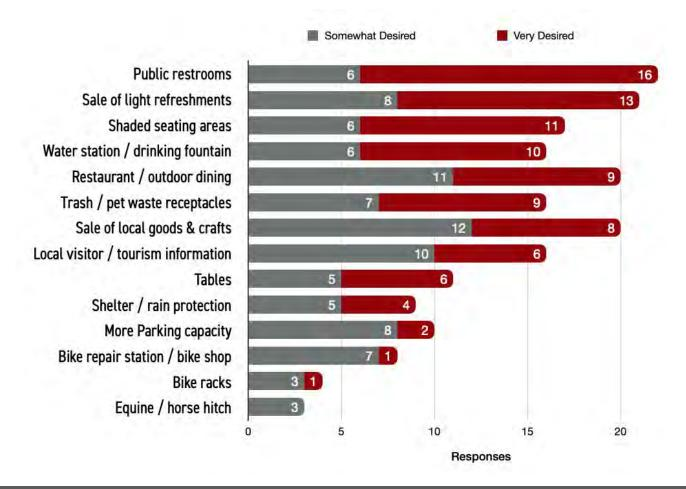
Rail Trail Survey



DID YOU STOP AND PAUSE IN WEST PAWLET FOR ANY OF THE FOLLOWING?

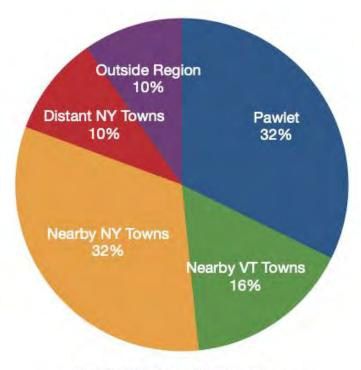






What amenities or services would you LIKE TO find here in West Pawlet?





Rail Trail Visitors - By Hometown

Where do you live?





Discussion topics:

Village landscaping & beautification Restoration of slate sidewalks New sidewalks / crosswalks ADA accessibility Rail trail enhancements Increasing tourism Creation of new local businesses Cleanup & restoration of vacant buildings General property/yard maintenance





Two Realms:

Public lands

- Road right-of-ways
- Town / State owned lands
- We have control / influence over





Two Realms:

Public lands

- Road right-of-ways
- Town / State owned lands
- We have control / influence over

Private lands

- Private ownership
- We don't have control / influence over





What is beautification?

Pawlet has its own casual identity

funky artistic neighborly quiet simple relaxing rural historic





What is beautification?

Pawlet has its own casual identity

funky artistic neighborly quiet simple relaxing rural historic

Not pushing any "Beverly Hills" fancy

Looking to identify little improvements which strengthen what we already have.



Public areas







Public Lands

- State owned property
- Town owned property
- Road right-of-ways

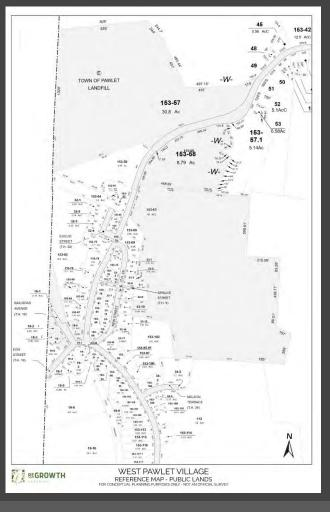




Public Lands

- State owned property
- Town owned property
- Road right-of-ways





Reference map provided

- Can draw ideas on map
- Where would you like to see improvements?
 - o Roadways and curbs?
 - Sidewalks and crosswalks?
 - Candscaping?
 - Other improvements?






WEST PAWLET VILLAGE MASTER PLAN



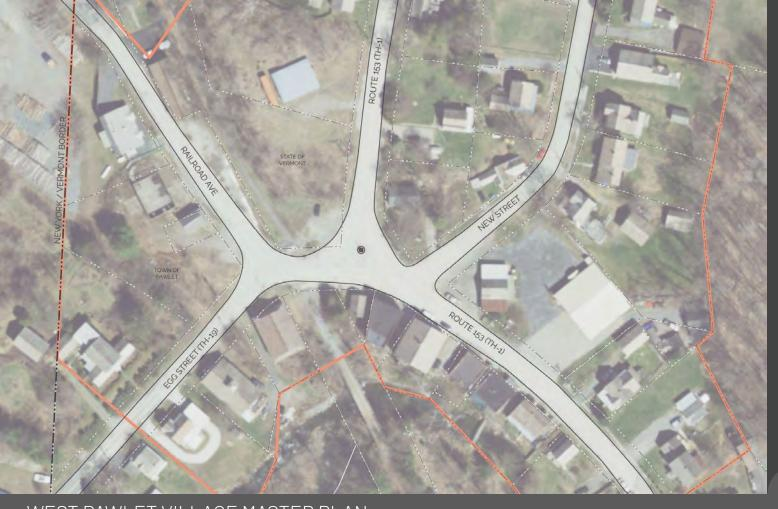






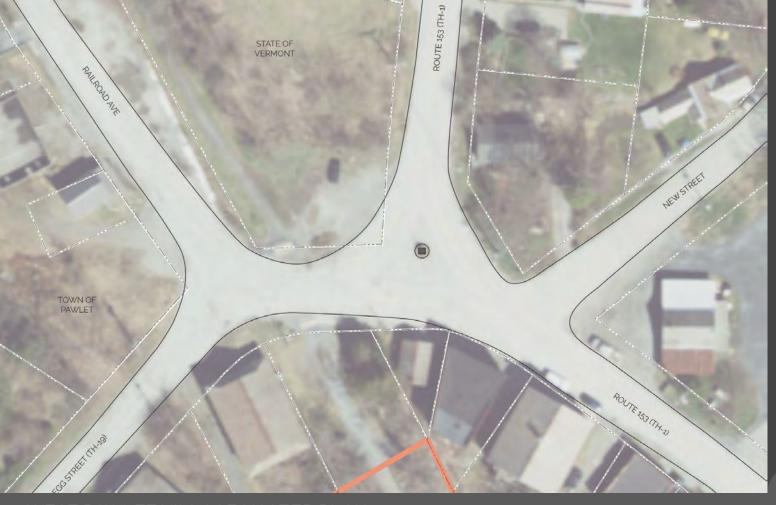


WEST PAWLET VILLAGE MASTER PLAN



Main Intersection





Existing Conditions





Alternate Concept

Room for more greenspace

Trees

Plantings





Rail Freight Shed

Ownership limbo

On state land

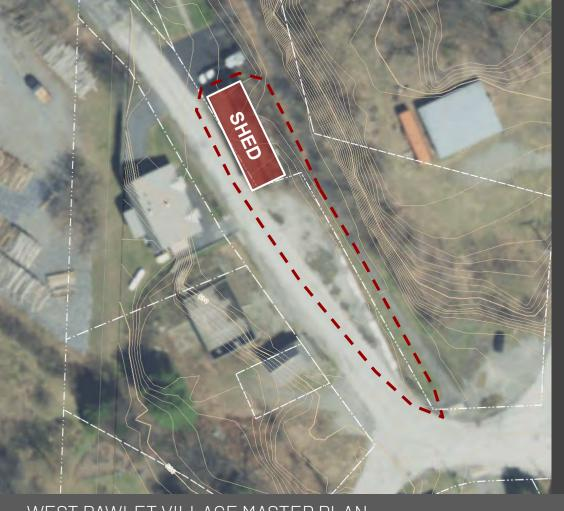
Needs to move

Would love to find way to re-use it somehow

Will likely go away








Rail Freight Shed

If shed goes away.....


What should we do with this area?

Desired improvements where shed used to be?





WEST PAWLET VILLAGE MASTER PLAN




Dutchies site

Somewhat awkward shaped site with slope.

Too small to subdivide.





Dutchies site

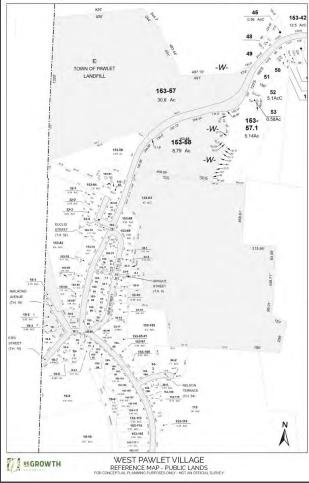
Somewhat awkward shaped site with slope.

Too small to subdivide.

Town could potentially use part of it and sell off rest.







Other?



Private land































Property Renovations

Two biggest obstacles to renovations:

Time & Money

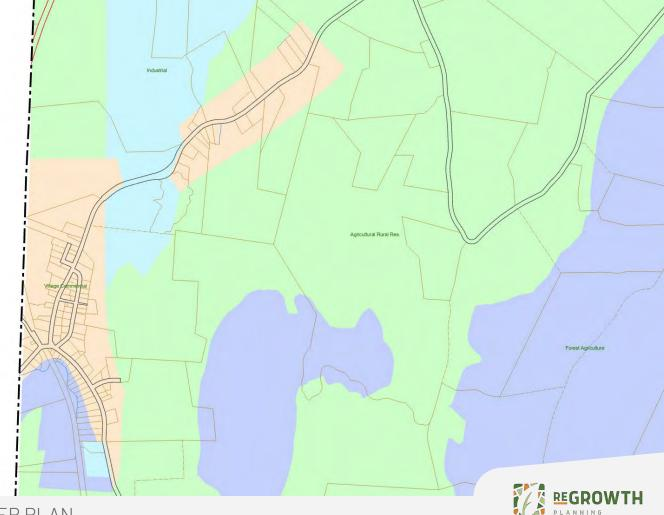
If you had the time and money to make improvements, what would you want to do?

Are there any local codes or regulations which are getting in your way?



Zoning

Village Commercial (VC)



Zoning

- Village Commercial (VC) covers large area
- Retail stores are conditional use (not permitted by right)
 - Vague, broad term
 - Could define specific types of stores desired, sizes
 - Provide easier approvals for types we want to attract
- Minimum setbacks, maximum building coverage, parking
- Could consider new district in heart of village which is tailored to what we want.



Suggested New Uses

- Local store (next meeting!)
- Community gathering space
- Co-op for local products
- Local child care
- Farmer's market
- Bike shop / rental

- Bakery / cafe
- Antiques
- Public restrooms
- Playground / park
- Dog park
- Game weigh station

What else?



Suggested New Uses

- Local store (next meeting!)
- Community gathering space
- Co-op for local products
- Local child care
- Farmer's market
- Bike shop / rental
- Farm stand?
- Dispensary?

- Bakery / cafe
- Antiques
- Public restrooms
- Playground / park
- Dog park
- Game weigh station



How to attract potential businesses?

What would make a business owner want to open up in WP?

- More people / customers
- Activity attracts activity
- Community events



Property maintenance

Some people commented on lack of upkeep

- Can be a sticky issue subjective
- Municipalities and code enforcement officers often don't want to come down on property owners.
- Are there specific problems in the code we can address?
- May be a better solution....





WEST PAWLET VILLAGE MASTER PLAN



Community Cleanup

IDEA: West Pawlet "Green Up" Day

- Annual village-wide event, held every spring
- Residents come together to make village improvements
- Public space improvements, plant flowers, paint, repair etc
- Clean up their yards, facades, plant landscaping
- Timed just before bulk-pickup trash collection
- Friendly competition, maybe silly awards or prizes
- Ends with community gathering, BBQ, kids games, etc.
- Great for community spirit, pride





WEST PAWLET VILLAGE MASTER PLAN

Community Cleanup

IDEA: Potential Volunteer Opportunities

- Several local people already have asked how they can help
- Number of people have offered to assist with other items

What are potential volunteer ideas?

Put together list and solicit helpers



Community Cleanup

IDEA: Fundraising Project

- Local crowd-funded improvements to village
- What are potential candidates?
- Put together list of potentials
- People could vote for improvements they most support
- One project chosen per year



Example communities

Are there examples in other communities you think might be good ideas in West Pawlet?



Other Discussion Topics?



Information on project webpage:

www.regrowthplanning.com/pawlet

You can submit additional comments and suggestions via our online form.



Thank you everyone!

www.regrowthplanning.com/pawlet

